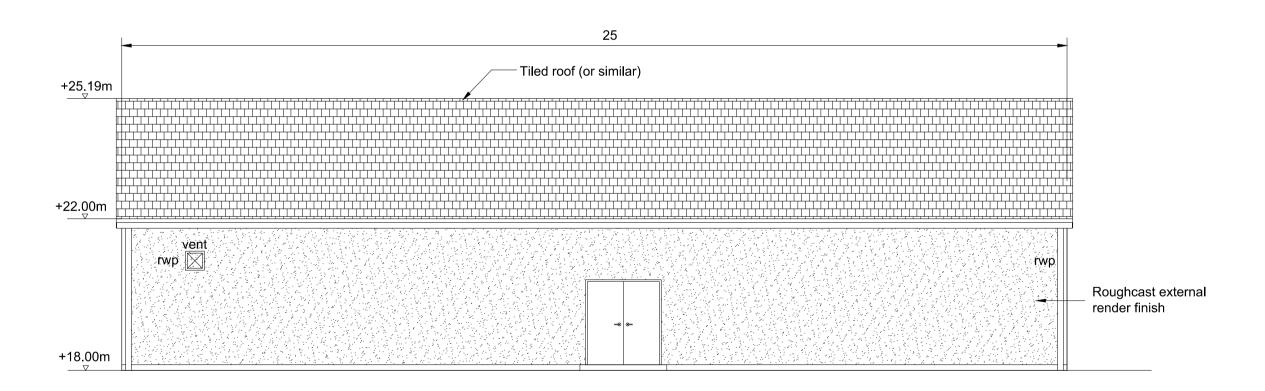
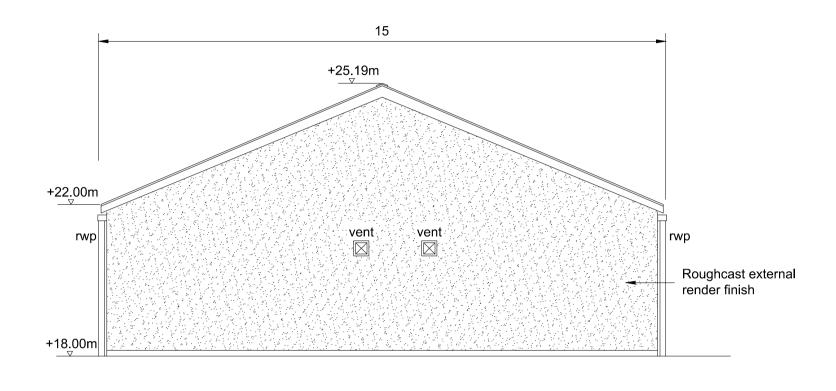


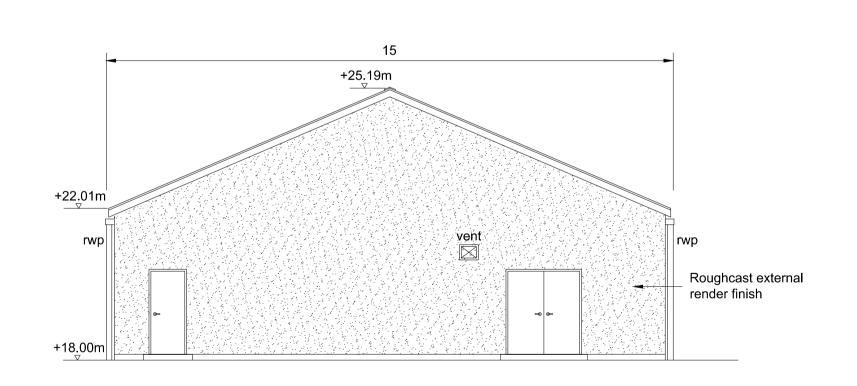
North Elevation



South Elevation



East Elevation



West Elevation

1. For planning purposes only. Not for construction. 2. All dimensions are in metres unless otherwise noted. 3. Where levels are shown, all levels are in metres above Malin Head datum. Key to symbols Reference drawings 229100428-MMD-00-XX-DR-E-1100 Site Location Plan - Key Plan 229100428-MMD-00-XX-DR-E-2998 Converter Station Compound Overall Site Layout 229100428-MMD-00-XX-DR-E-3036 Converter Station
400kV Control Building - Plan and Section PL1 25/06/2021 SHY Issued for Planning DH TK Rev Date Drawn Description Ch'k'd App'd South Block Rockfield Dundrum Dublin 16 MOTT Ireland **MACDONALD** T +353 (0)1 291 6700 W www.mottmac.com Client EIRGRID Celtic Interconnector Converter Station 400kV Control Building Elevations I. Eustace Eng check D. Hassett Coordination D. Monaghan B. Zulueta Approved T. Keane Security APR PL1 STD

Designed Drawn Dwg check D. Monaghan Scale at A1 1:100 Drawing Number 229100428-MMD-00-XX-DR-E-3037

This document is issued for the party which commissioned it and for specific purposes connected with the captioned project only. It should not be relied upon by any other party or used for any other purpose. We accept no responsibility for the consequences of this document being relied upon by any other party, or being used for any other purpose, or containing any error or omission which is due to an error or omission in data supplied to us by other parties.